NORTH DAKOTA CROP, LIVESTOCK & WEATHER REPORT



Cooperating With:
NDSU EXTENSION SERVICE,
FARM SERVICE AGENCY,
ND AG WEATHER NETWORK (NDAWN)
and

UND AEROSPACE REGIONAL WEATHER INFORMATION CENTER

Released: April 6, 2009 For Week Ending: April 5, 2009

ND-CW1409

General: Significant amounts of snow cover remained across the state with below normal temperatures for the week ending April 5, according to the USDA, National Agricultural Statistics Service, North Dakota Field Office. Limited access to fields and poor roads have created difficult conditions. General farm activity progress was limited, except for some producers who harvested last season's corn and sunflowers. Marketing grain and calving were difficult due to road restrictions and late season snow cover. Topsoil moisture supplies were rated 2 percent short, 58 adequate and 40 surplus, compared with 31 percent very short, 31 short, 35 adequate and 3 surplus on April 6, 2008.

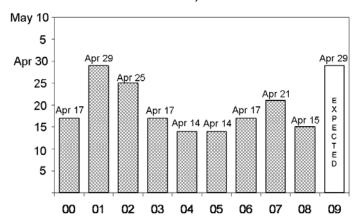
<u>Crops</u>: The long winter continued to hamper much of the state and reporters expect a later than normal start to the 2009 season. The statewide average starting date for fieldwork is expected to be April 29, unchanged from the previous week's estimate and 2 weeks behind last year. The expected starting date ranged from April 9 in the south central district to May 7 in the west central district. The statewide five-year (2004-2008) average starting date is April 16.

Planting: Percent Completed
North Dakota, Week Ending April 5, 2009 1

		2004-			
Crop	April 5,	March 29,	April 5,	2008	
	2009	2009 2008		Avg	
	Percent	Percent	Percent	Percent	
Barley	0	NA	1	0	
Spring Wheat	0	NA	2	1	
Dry Edible Peas	0	NA	1	NA	

¹ Progress is based on current intended acreage. NA = Not Available

Average Start Date for Fieldwork North Dakota, 2000-2009





Livestock: Reporters noted that the long, cold, wet winter has been particularly hard on cattle and calves with reports of higher than normal death loss. Calving and lambing have been a challenge due to the cold and muddy conditions. Feed supplies were dwindling and hard to access due to the unseasonably late snow cover. Calving and lambing were 52 and 64 percent complete, respectively. Cow conditions were rated 2 percent very poor, 8 poor, 38 fair, 48 good and 4 excellent. Calf conditions were rated 1 percent very poor, 8 poor, 36 fair, 52 good and 3 excellent. Sheep conditions were rated 6 percent poor, 35 fair, 54 good and 5 excellent. Lamb conditions were rated 1 percent very poor, 7 poor, 32 fair, 56 good and 4 excellent. Shearing gained 10 percentage points and was 79 percent complete.

Hay and forage supplies were rated 15 percent very short, 35 short, 49 adequate and 1 surplus, compared with last year's rating of 1 percent very short, 7 short, 84 adequate and 8 surplus. Grain and concentrate supplies were 6 percent very short, 12 short, 80 adequate and 2 surplus. Pasture and ranges were still dormant across the state.

Livestock Condition North Dakota, Week Ending April 5, 2009

Livestock	Very Poor	Poor	Fair	Good	Excellent	
	Percent	Percent	Percent	Percent	Percent	
Cows	2	8	38	48	4	
Calves	1	8	36	52	3	
Sheep	0	6	35	54	5	
Lambs	1	7	32	56	4	

<u>Soil Temperatures</u>: Average soil temperatures on April 5, ranged from a low of 28 degrees F in Langdon to a high of 34 in Watford City. Last year on April 6, average soil temperatures ranged from 32 degrees F to 39. These readings reflect daily average temperatures under 4 inches of bare soil recorded by the North Dakota Agricultural Weather Network (NDAWN).

Average Soil Temperatures*, April 5, 2009

Average 3011 Temperatures , April 3, 2009						
Station	Temperature	Station	Temperature			
	Degrees F		Degrees F			
NORTHWEST		CENTRAL				
Bowbells	32	Carrington	32			
Minot	32	Robinson	31			
Williston	33	Streeter	30			
NORTH CENTRAL		EAST CENTRAL				
Baker	31	Dazey	31			
Bottineau	32	Fargo	31			
Rolla	31	SOUTHWEST				
NORTHEAST		Bowman	31			
Cavalier	31	Dickinson	32			
Grand Forks	33	SOUTH CENTRAL				
Langdon	28	Linton	31			
WEST CENTRAL		SOUTHEAST				
Turtle Lake	31	Oakes	32			
Watford City	34	Wyndmere	32			

*Thermometers located 4 inches under bare soil. Source: NDAWN, Department of Soil Science, NDSU.

PRESORTED FIRST CLASS MAIL POSTAGE & FEES PAID USDA PERMIT NO G-38

OFFICIAL BUSINESS Penalty for Private Use, \$300

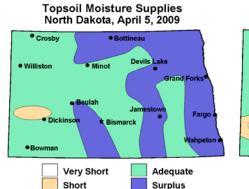
ADDRESS SERVICE REQUESTED

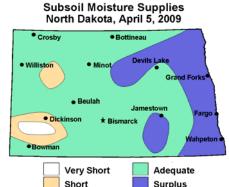
NORTH DAKOTA CROP WEATHER REPORT, Week Ending April 5, 2009

Page Two

Soil Moisture Supplies North Dakota, Week Ending April 5, 2009

	April 5, 2009	April 6, 2008	
<u>, </u>	Percent	Percent	
Topsoil			
Very Short	0	31	
Short	2	31	
Adequate	58	35	
Surplus	40	3	
Subsoil			
Very Short	2	26	
Short	6	37	
Adequate	63	36	
Surplus	29	1	





Weather: Temperatures were below normal statewide for the week of March 30 to April 5. Temperatures were well below normal in the southern and central areas of the state mainly because of additional snowfall in this area from March 29-31. A storm system affected the southeastern part of the state on Monday and Tuesday with heavy snow. Highs were in the mid-20s to mid-30s. A few snow showers affected the northern and eastern areas on Wednesday. Highs were mainly in the 30s. Thursday was dry with highs in the 30s to low 40s. Dry conditions continued for Friday and Saturday with in the 30s. Sunday was dry and cooler with highs in the upper 20s to mid-30s.

Outlook, April 6-12: Temperatures will be near to below normal for much of the week with above normal temperatures returning by late in the week. Precipitation will be below normal for most of the state. The only significant chance of precipitation will come late in the week in the form of rain and mainly in the eastern half of the state. Monday will start out cold and dry with highs in the 30s statewide. Tuesday and Wednesday will be dry with highs in the upper 30s to low 40s over snow covered areas and in the mid to upper 40s elsewhere. Thursday and Friday will be dry with highs in the lower to mid-40s over snow covered areas to the upper 40s to lower 50s elsewhere. Highs on Saturday will be in the low to mid-50s statewide with dry conditions. Highs on Sunday will be in the 50s with a chance of rain. Flooding will continue in the Red River Valley and will become more likely statewide as the snow cover melts by late in the week.

Temperature & Precipitation: Districts and Stations North Dakota, Week ending April 5, 2009

Horar Bartota, Wook orlaing April 6, 2000							
District	Average Temperature		Seasonal Precipitation Beginning April 1 ¹				
Averages	Past Week	Depart Normal ²	Past Week	Total	Depart Normal ²		
	(Degrees F)	(Degrees F)	(Inches)	(Inches)	(Inches)		
Northwest (1)	25	-8					
N. Central(2)	25	-7	,				
Northeast (3)	26	-7					
W. Central(4)	25	-11					
Central (5)	24	-11					
E. Central(6)	25	-9					
Southwest(7)	19	-17					
S. Central(8)	23	-13					
Southeast(9)	25	-10					

¹ Precipitation amounts may vary due to an inaccurate snowfall melt. ² Normal is the 1971-2000 average. NA=Not available. Weather data collected from NDAWN stations and compiled by UND Aerospace Regional Weather Information Center.

Temperature & Precipitation: Districts and Stations North Dakota, Week ending April 5, 2009

District High Low Past Week Total Depart Normal 2	Stations	Temperature Past Week		Seasonal Precipitation Beginning April 1 ¹			
(1) Bowbells Williston Mohall Minot Agrees F) Williston Minot Add Agrees				Past		Depart	
Williston 44 19 Mohall 37 10 Minot 37 14 (2) Baker 35 16 Bottineau 38 15 Rugby 35 14 (3) Cando 35 16 Cavalier 35 19 Forest River 36 23 Langdon 32 13 St. Thomas 33 21 (4) Hazen 35 7 Turle Lake 36 14 Watford City 43 19 NOT AVAILABLE (5) Carrington 47 11 NOT AVAILABLE (5) Carrington 47 11 NOT AVAILABLE (6) Dazey 35 14 12 (6) Dazey 36 12 12 Fargo 38 16 16 Hillsboro 36 15 (7) Beach 38 10 Bowman 30 6 Dickinson 36 0 Hettinger 34 <		(Degrees F)	(Degrees F)	(Inches)	(Inches)		
Mohall 37 10 Minot 37 14 (2) Baker 35 16 Bottineau 38 15 Rugby 35 14 (3) Cando 35 16 Cavalier 35 19 Forest River 35 21 Grand Forks 36 23 Langdon 32 13 St. Thomas 33 21 (4) Hazen 35 7 Turtle Lake 36 14 Watford City 43 19 NOT AVAILABLE (5) Carrington 47 11 Harvey 35 14 Jamestown 33 11 Robinson 34 15 Streeter 34 12 (6) Dazey 36 12 Fargo 38 10 Bowman 30 6 Dickinson 36 0 Hettinger 34 3 (8) Mandan 34 13 <td< td=""><td>(1) Bowbells</td><td>36</td><td>7</td><td></td><td></td><td>•</td></td<>	(1) Bowbells	36	7			•	
Minot 37 14 (2) Baker 35 16 Bottineau 38 15 Rugby 35 14 (3) Cando 35 16 Cavalier 35 19 Forest River 35 21 Grand Forks 36 23 Langdon 32 13 St. Thomas 33 21 (4) Hazen 35 7 Turtle Lake 36 14 Watford City 43 19 NOT AVAILABLE (5) Carrington 47 11 Harvey 35 14 Jamestown 33 11 Robinson 34 15 Streeter 34 12 (6) Dazey 36 12 Fargo 38 16 Hillsboro 36 15 (7) Beach 38 10 Bowman 30 6 Dickinson 36 0 Hettinger 34 3 (8) Mandan 34 13 Linton 34 13 Linton 34 13 (9) Edgeley 40 9 Oakes 40 17	Williston	44	19				
(2) Baker	Mohall	37	10				
Bottineau 38 15 Rugby 35 14 (3) Cando 35 16 Cavalier 35 19 Forest River 35 21 Grand Forks 36 23 Langdon 32 13 St. Thomas 33 21 (4) Hazen 35 7 Turtle Lake 36 14 Watford City 43 19 NOT AVAILABLE (5) Carrington 47 11 Harvey 35 14 Jamestown 33 11 Robinson 34 15 Streeter 34 12 (6) Dazey 36 12 Fargo 38 16 Hillsboro 36 15 (7) Beach 38 10 Bowman 30 6 Dickinson 36 0 Hettinger 34 3 (8) Mandan 34 13 Linton 34 13	Minot	37	14				
Rugby 35 14 (3) Cando 35 16 Cavalier 35 19 Forest River 35 21 Grand Forks 36 23 Langdon 32 13 St. Thomas 33 21 (4) Hazen 35 7 Turtle Lake 36 14 Watford City 43 19 NOT AVAILABLE (5) Carrington 47 11 Harvey 35 14 14 Jamestown 33 11 15 Streeter 34 12 12 Fargo 38 16 16 Hillsboro 36 15 15 (7) Beach 38 10 10 Bowman 30 6 0 Dickinson 36 0 0 Hettinger 34 3 (8) Mandan 34 13 Linton 34 13 Qakes 40 17	(2) Baker	35	16				
(3) Cando	Bottineau	38	15				
Cavalier 35 19 Forest River 35 21 Grand Forks 36 23 Langdon 32 13 St. Thomas 33 21 (4) Hazen 35 7 Turtle Lake 36 14 Watford City 43 19 NOT AVAILABLE (5) Carrington 47 11 Harvey 35 14 Jamestown 33 11 Robinson 34 15 Streeter 34 12 Fargo 38 16 Hillsboro 36 15 (7) Beach 38 10 Bowman 30 6 Dickinson 36 0 Hettinger 34 3 (8) Mandan 34 13 Linton 34 13 Oakes 40 17	Rugby	35	14				
Forest River Grand Forks Langdon St. Thomas 33 St. Thomas 33 St. Thomas 33 St. Thomas 35 Turtle Lake Watford City 43 Harvey 35 Jamestown Robinson 34 Streeter 34 Hillsboro 36 Hillsboro 36 Dickinson 36 Dickinson 37 Bowman Bowman Dickinson 36 Hettinger 38 Bowman Stedeley Oakes 40 Dickes 40 Dickinson 34 Dickes 41 Dickinson 34 Dickinson 34 Dickinson 35 Dickinson 36 Dickinson 37 Dickinson 38 Dickinson 39 Dickinson 39 Dickinson 39 Dickinson 39 Dickinson 39 Dickinson 30 Dickinson 31 Dickinson 32 Dickinson 33 Dickinson 34 Dickinson 34 Dickinson 34 Dickinson 35 Dickinson 36 Dickinson 37 Dickinson 38 Dickinson 39 Dickinson 30 Dickin	(3) Cando	35	16				
Grand Forks Langdon 32 Langdon 32 St. Thomas 33 21 (4) Hazen 35 Turtle Lake Watford City 43 19 NOT AVAILABLE (5) Carrington 47 11 Harvey 35 14 Jamestown 33 11 Robinson 34 15 Streeter 34 12 (6) Dazey 36 Hillsboro 36 Hillsboro 36 Dickinson 36 Dickinson 36 Dickinson 36 Dickinson 36 Dickinson 36 Dickinson 37 Bowman 38 Bowman 30 Bowman 3	Cavalier	35	19				
Langdon 32 13 St. Thomas 33 21 (4) Hazen 35 7 Turtle Lake 36 14 Watford City 43 19 NOT AVAILABLE (5) Carrington 47 11 Harvey 35 14 Jamestown 33 11 Robinson 34 15 Streeter 34 12 (6) Dazey 36 12 Fargo 38 16 Hillsboro 36 15 (7) Beach 38 10 Bowman 30 6 Dickinson 36 0 Hettinger 34 3 (8) Mandan 34 13 Linton 34 13 (9) Edgeley 40 9 Oakes 40 17	Forest River	35	21				
St. Thomas 33 21 (4) Hazen 35 7 Turtle Lake 36 14 Watford City 43 19 NOT AVAILABLE (5) Carrington 47 11 Harvey 35 14 Jamestown 33 11 Robinson 34 15 Streeter 34 12 (6) Dazey 36 12 Fargo 38 16 Hillsboro 36 15 (7) Beach 38 10 Bowman 30 6 Dickinson 36 0 Hettinger 34 3 (8) Mandan 34 13 Linton 34 13 (9) Edgeley 40 9 Oakes 40 17	Grand Forks	36	23				
(4) Hazen 35 7 Turtle Lake 36 14 Watford City 43 19 NOT AVAILABLE (5) Carrington 47 11 Harvey 35 14 Jamestown 33 11 Robinson 34 15 Streeter 34 12 Fargo 38 16 Hillsboro 36 15 (7) Beach 38 10 Bowman 30 6 Dickinson 36 0 Hettinger 34 3 (8) Mandan 34 13 Linton 34 13 (9) Edgeley 40 9 Oakes 40 17	Langdon	32	13				
Turtle Lake Watford City 43	St. Thomas	33	21				
Watford City 43 19 NOT AVAILABLE (5) Carrington 47 11 Harvey 35 14 Jamestown 33 11 Robinson 34 15 Streeter 34 12 (6) Dazey 36 12 Fargo 38 16 Hillsboro 36 15 (7) Beach 38 10 Bowman 30 6 Dickinson 36 0 Hettinger 34 3 (8) Mandan 34 13 Linton 34 13 (9) Edgeley 40 9 Oakes 40 17	(4) Hazen	35	7				
(5) Carrington 47 11 Harvey 35 14 Jamestown 33 11 Robinson 34 15 Streeter 34 12 (6) Dazey 36 12 Fargo 38 16 Hillsboro 36 15 (7) Beach 38 10 Bowman 30 6 Dickinson 36 0 Hettinger 34 3 (8) Mandan 34 13 Linton 34 13 (9) Edgeley 40 9 Oakes 40 17	Turtle Lake	36	14				
Harvey 35 14 Jamestown 33 11 Robinson 34 15 Streeter 34 12 (6) Dazey 36 12 Fargo 38 16 Hillsboro 36 15 (7) Beach 38 10 Bowman 30 6 Dickinson 36 0 Hettinger 34 3 (8) Mandan 34 13 Linton 34 13 (9) Edgeley 40 9 Oakes 40 17	Watford City	43	19	NOT	AVAILABLE		
Jamestown 33 11 Robinson 34 15 Streeter 34 12 (6) Dazey 36 12 Fargo 38 16 Hillsboro 36 15 (7) Beach 38 10 Bowman 30 6 Dickinson 36 0 Hettinger 34 3 (8) Mandan 34 13 Linton 34 13 (9) Edgeley 40 9 Oakes 40 17	(5) Carrington	47	11				
Robinson 34 15 Streeter 34 12 (6) Dazey 36 12 Fargo 38 16 Hillsboro 36 15 (7) Beach 38 10 Bowman 30 6 Dickinson 36 0 Hettinger 34 3 (8) Mandan 34 13 Linton 34 13 (9) Edgeley 40 9 Oakes 40 17	Harvey	35	14				
Streeter 34 12 (6) Dazey 36 12 Fargo 38 16 Hillsboro 36 15 (7) Beach 38 10 Bowman 30 6 Dickinson 36 0 Hettinger 34 3 (8) Mandan 34 13 Linton 34 13 (9) Edgeley 40 9 Oakes 40 17	Jamestown	33	11				
(6) Dazey 36 12 Fargo 38 16 Hillsboro 36 15 (7) Beach 38 10 Bowman 30 6 Dickinson 36 0 Hettinger 34 3 (8) Mandan 34 13 Linton 34 13 (9) Edgeley 40 9 Oakes 40 17	Robinson	34	15				
Fargo 38 16 Hillsboro 36 15 (7) Beach 38 10 Bowman 30 6 Dickinson 36 0 Hettinger 34 3 (8) Mandan 34 13 Linton 34 13 (9) Edgeley 40 9 Oakes 40 17	Streeter	34	12				
Hillsboro 36 15 (7) Beach 38 10 Bowman 30 6 Dickinson 36 0 Hettinger 34 3 (8) Mandan 34 13 Linton 34 13 (9) Edgeley 40 9 Oakes 40 17	(6) Dazey	36	12				
(7) Beach 38 10 Bowman 30 6 Dickinson 36 0 Hettinger 34 3 (8) Mandan 34 13 Linton 34 13 (9) Edgeley 40 9 Oakes 40 17	Fargo	38	16				
Bowman 30 6 Dickinson 36 0 Hettinger 34 3 (8) Mandan 34 13 Linton 34 13 (9) Edgeley 40 9 Oakes 40 17	Hillsboro	36	15				
Dickinson 36 0 Hettinger 34 3 (8) Mandan 34 13 Linton 34 13 (9) Edgeley 40 9 Oakes 40 17	(7) Beach	38	10				
Hettinger 34 3 (8) Mandan 34 13 Linton 34 13 (9) Edgeley 40 9 Oakes 40 17	Bowman	30	6				
(8) Mandan 34 13 Linton 34 13 (9) Edgeley 40 9 Oakes 40 17	Dickinson	36	0				
Linton 34 13 (9) Edgeley 40 9 Oakes 40 17	Hettinger	34	3				
(9) Edgeley 40 9 Oakes 40 17	(8) Mandan	34	13				
Oakes 40 17	Linton	34	13				
40 11	(9) Edgeley	40	9				
Wyndmere 36 13	Oakes	40	17				
¹ Procipitation amounts may yary due to an inaccurate spowfall molt. ² Normal is	Wyndmere	36	13				

¹ Precipitation amounts may vary due to an inaccurate snowfall melt. ² Normal is the 1971-2000 average. NA=Not Available. Weather data collected from NDAWN stations and compiled by UND Aerospace Regional Weather Information Center.