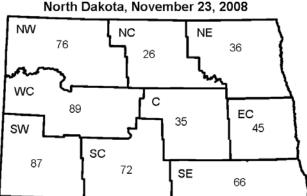
NORTH DAKOTA CROP, LIVESTOCK & WEATHER REPORT

Released: November 24, 2008 For Week Ending: November 23, 2008 ND-CW4708

General: Frozen ground allowed harvest to progress in some areas last week, according to the USDA, National Agricultural Statistics Service, North Dakota Field Office. Moisture content in corn remained a concern for producers as elevators were busy drying corn, according to reporters. Topsoil moisture supplies were unchanged from the previous week and were rated 7 percent very short, 11 short, 64 adequate and 18 surplus. Subsoil moisture supplies were rated 13 percent very short, 20 short, 52 adequate and 15 surplus. Statewide, on average, there were 4.4 days suitable for fieldwork last week.

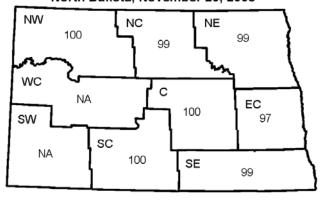
<u>Crops</u>: Corn for grain harvest advanced 20 percentage points to 53 percent complete, compared with 99 percent last year and the five-year (2003-2007) average of 93 percent. The soybean harvest was virtually complete by week's end. The sunflower harvest reached 89 percent complete, compared with 99 percent last year and 97 percent on average.

Livestock: Main activities last week included moving cattle off pastures and selling calves. Stockwater supplies decreased slightly from the previous week and were rated 58 percent adequate to surplus.



Corn for Grain: Percent Harvested North Dakota, November 23, 2008

Soybeans: Percent Harvested North Dakota, November 23, 2008



USDA, NASS USDA, NASS North Dakota Field Office

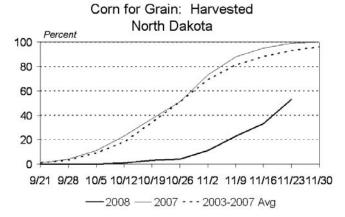
Cooperating With: NDSU EXTENSION SERVICE, FARM SERVICE AGENCY, ND AG WEATHER NETWORK (NDAWN) and UND AEROSPACE REGIONAL WEATHER INFORMATION CENTER

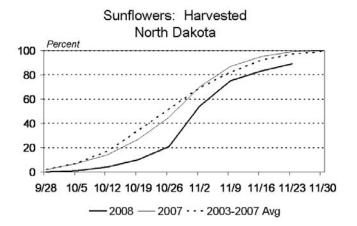
Crop Development Progress North Dakota, Week Ending November 23, 2008 ¹²

North Dakota, week Ending November 23, 2008							
	N N	2003-					
Crop	Nov 23,	Nov 16,	Nov 23,	2007			
	2008	2008	2007	Avg			
	Percent	Percent	Percent	Percent			
Corn							
Harvested for Grain	53	33	99	93			
Soybeans							
Harvested	98	94	100	100			
Sunflowers							
Harvested	89	83	99	97			

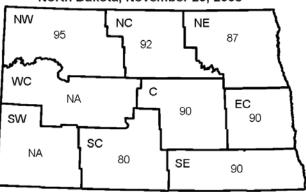
¹Crop development percents represent all acreage in or beyond each stage.

Progress is based on current intended acreage. NA = Not Available





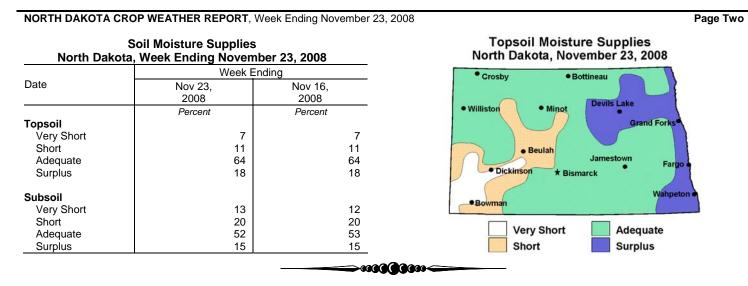
Sunflower: Percent Harvested North Dakota, November 23, 2008



~ Compiled and Published by ~

USDA, National Agricultural Statistics Service, North Dakota Field Office • P.O. Box 3166 • Fargo, ND 58108 • 701-239-5306 E-mail: nass-nd@nass.usda.gov • Internet: http://www.nass.usda.gov/nd/ OFFICIAL BUSINESS Penalty for Private Use, \$300

ADDRESS SERVICE REQUESTED



CROP WEATHER

Weather: This past week was drier than normal across much of the state with near normal precipitation in the far southern and southwest part of the state. Temperatures were near to below normal in the eastern half of the state with above normal temperatures in the west. Monday was dry with highs in the mid-20s to mid-30s. Tuesday was mostly dry with highs ranging from the low 30s in the east to low 60s in the west. Highs on Wednesday were in the 30s with mostly dry conditions across the state. Thursday was dry with highs in the mid-teens to mid-20s. Highs on Friday were mostly in the 20s with some snow showers in the far southern and southwestern parts of the state. Saturday was dry with highs in the upper 20s to low 40s. Dry conditions continued on Sunday with highs in the mid-30s to mid-40s.

Outlook, November 24-30: This week looks to have near to above normal temperatures and below normal precipitation statewide. Monday will start out the week with highs ranging from the mid-20s in the east to the mid-40s in the west. There will be a chance for a few snow showers in the far eastern part of the state. Highs on Tuesday and Wednesday will be in the 30s and 40s with dry conditions. Thursday will be dry with highs mostly in the 30s. There will be a chance of snow in the eastern part of the state on Friday with highs in the mid-20s to mid-30s. Saturday and Sunday will be dry with highs in the upper 20s to 30s.

Temperature & Precipitation: Districts and Stations
North Dakota, Week ending November 23, 2008

District Averages	Average Temperature		Seasonal Precipitation Beginning April 1 ¹				
	Past Week	Depart Normal ²	Past Week	Total	Depart Normal ²		
	(Degrees F)	(Degrees F)	(Inches)	(Inches)	(Inches)		
Northwest(1)	28	5					
N. Central(2)	15	-4					
Northeast (3)	19	-2					
W. Central(4)	30	5					
Central (5)	19	-3	NO	Γ AVAILABLE			
E. Central(6)	21	0					
Southwest(7)	38	12					
S. Central(8)	27	2					
Southeast(9)	22	-1					

¹ Precipitation amounts may vary due to an inaccurate snowfall melt. ² Normal is the 1971-2000 average. NA=Not available. Weather data collected from NDAWN stations and compiled by UND Aerospace Regional Weather Information Center.

Temperature & Precipitation: Districts and Stations North Dakota, Week ending November 23, 2008

Stations		Temperature Past Week		Seasonal Precipitation Beginning April 1 ¹			
by District	High	Low	Past Week	Total	Depart Normal		
	(Degrees F)	(Degrees F)	(Inches)	(Inches)	(Inches)		
(1) Bowbells	57	4					
Williston	54	13					
Mohall	46	1					
Minot	46	3					
(2) Baker	36	-4					
Bottineau	40	-5					
Rugby	38	-10					
(3) Cando	36	-4					
Cavalier	39	-5					
Forest River	41	3					
Grand Forks	44	5					
Langdon	34	-1					
St. Thomas	40	1					
(4) Hazen	53	10					
Turtle Lake	40	4					
Watford City	60	14					
(5) Carrington	38	-3	NOT	AVAILAE	LE		
Harvey	41	-5					
Jamestown	40	-2					
Robinson	42	2					
Streeter	42	3					
(6) Dazey	43	-2					
Fargo	41	5					
Hillsboro	42	2					
(7) Beach	65	13					
Bowman	62	14					
Dickinson	61	15					
Hettinger	59	16					
(8) Mandan	50	7					
Linton	45	7					
(9) Edgeley	45	3					
Oakes	40	3					
Wyndmere	39	4					

¹ Precipitation amounts may vary due to an inaccurate snowfall melt. ² Normal is the 1971-2000 average. NA=Not Available. Weather data collected from NDAWN stations and compiled by UND Aerospace Regional Weather Information Center.