

# Web Service – Beased Vegetation Condition Monitoring System - VegScape





Zhengwei Yang†, Genong Yu‡, Liping Di‡, Bei Zhang‡, Weiguo Han‡, Rick Mueller†

#### INTRODUCTION

The United States Department of Agriculture (USDA), National Agricultural Statistics Services (NASS) used a bi-weekly AVHRR normalized difference vegetation index (NDVI) composite to monitor crop vegetation condition. The AVHRR NDVI maps were valuable in providing a spatially complete view of crop vegetation condition. However, their low spatial resolution of 1km, bi-weekly period, and non geo-referenced JPEG image posting cannot provide crop specific information. Also, they cannot meet the timeliness requirement, and are difficult to navigate and quantitatively analyze as well. Therefore, the NASA 250m resolution MODIS daily surface reflectance data are used to replace the AVHRR NDVI, and a new interactive Web-based vegetation condition monitoring system - VegScape is proposed. It automatically obtains and processes near real-time MODIS data, generate various vegetation condition indices, and allows one to query, visualize, disseminate, and analyze geospatial vegetation condition data through standard geospatial Web services.

#### **OBJECTIVE**

Develop an operational National Crop Condition Monitoring System – VegScape using 250m MODIS daily surface reflectance data (MOD09GQ) to produce crop vegetation condition data products that are complementary to existing NASS crop condition products:

- •To improve NASS vegetation condition monitoring spatial and temporal resolution.
- To improve the science, objectivity, robustness and defensibility of nationwide crop vegetation condition monitoring operation at NASS
  To enhance data accessibility, interoperability, online analytics, and dissemination.
- •To provide capabilities of automatic near real-time MODIS data retrieval, processing, on-line geospatial crop vegetation condition data access, on-line analytics, dissemination, publishing over the web via interactive maps.

# **VEGETATION INDICES**

$$NDVI = (IR-R)/(IR+R)$$

$$MVCI = \frac{NDVI(x,y) - NDVI_m(x,y)}{NDVI_m(x,y)} \times 100$$

$$RMVCI = \frac{NDVI_i(x,y) - NDVI_{med}(x,y)}{NDVI_{med}(x,y)} \times 100\%$$

$$RVCI = \frac{NDVI_i(x,y) - NDVI_{i-1}(x,y)}{NDVI_{i-1}(x,y)} \times 100\%$$

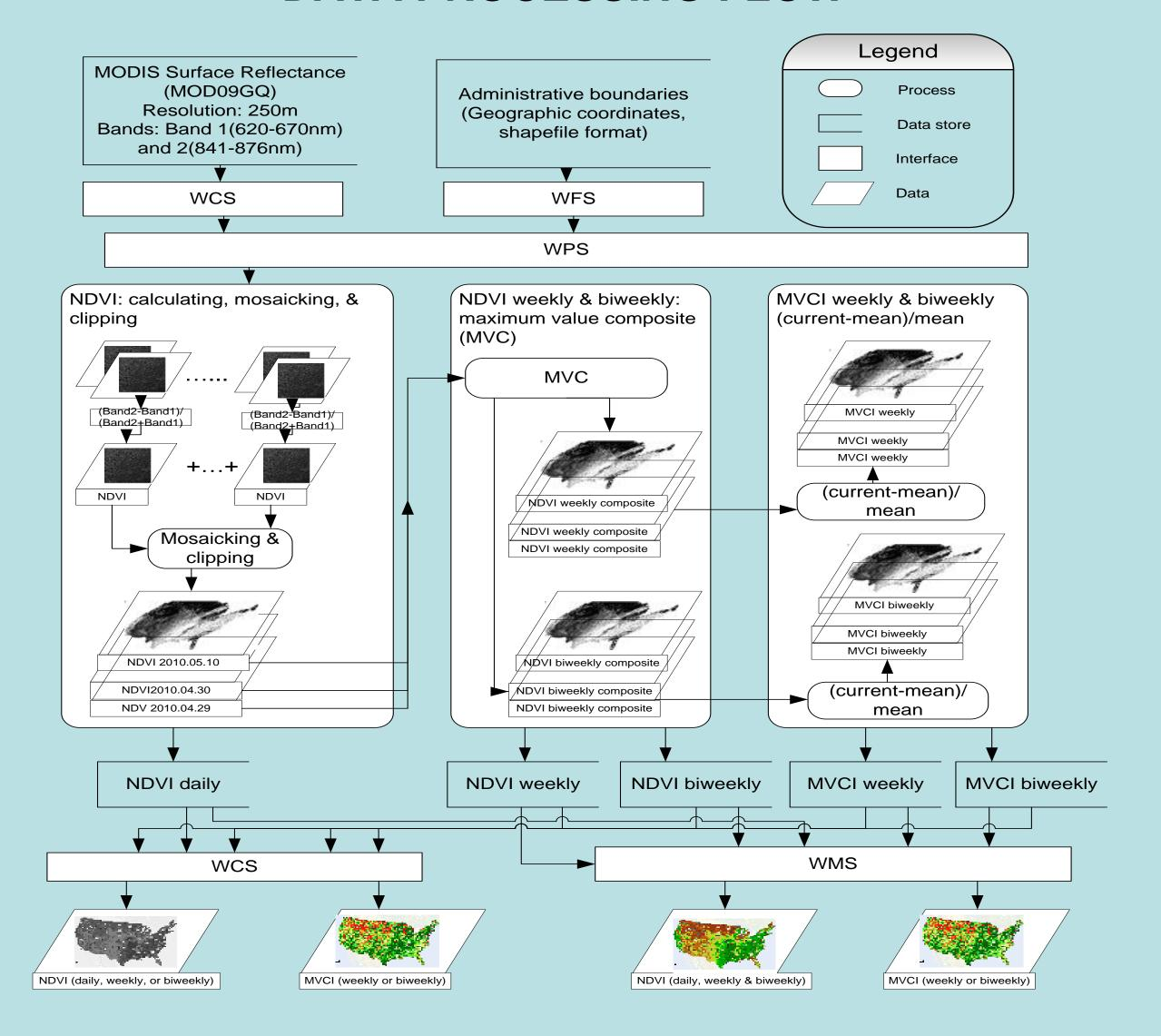
$$VCI = \frac{NDVI(x,y) - NDVI_{min}(x,y)}{NDVI_{max}(x,y) - NDVI_{min}(x,y)} \times 100\%$$

## **USER REQUIREMENTS**

Reasonable performance with no user burden

- •No client software development and installation.
- No special software tools needed.
- •No specialized knowledge and training needed.
- Interactive vegetation condition mapping.
- •On-the-fly data processing and presentation.
- •Online crop vegetation condition analytics.

#### DATA PROCESSING FLOW

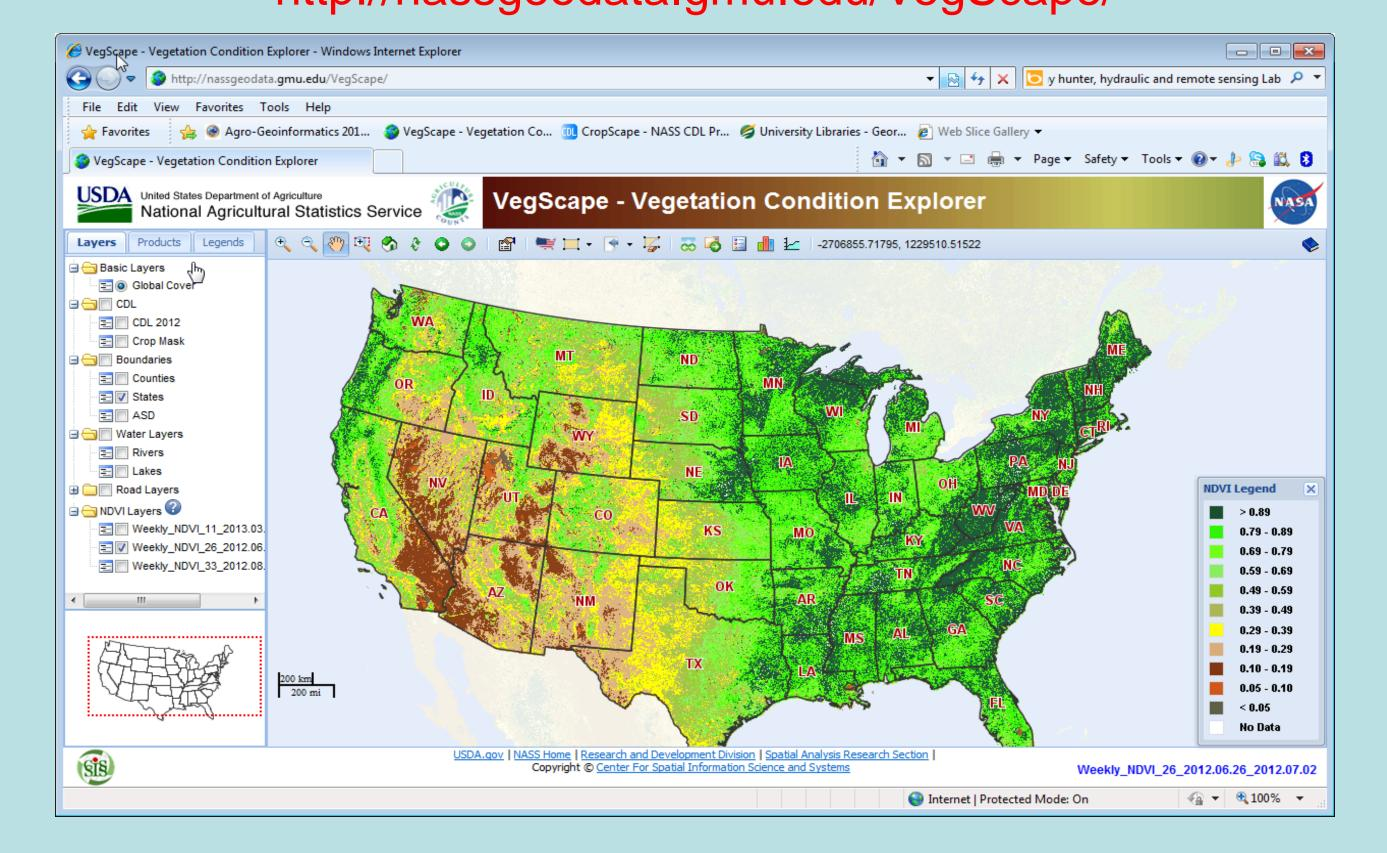


#### **TECHNOLOGIES**

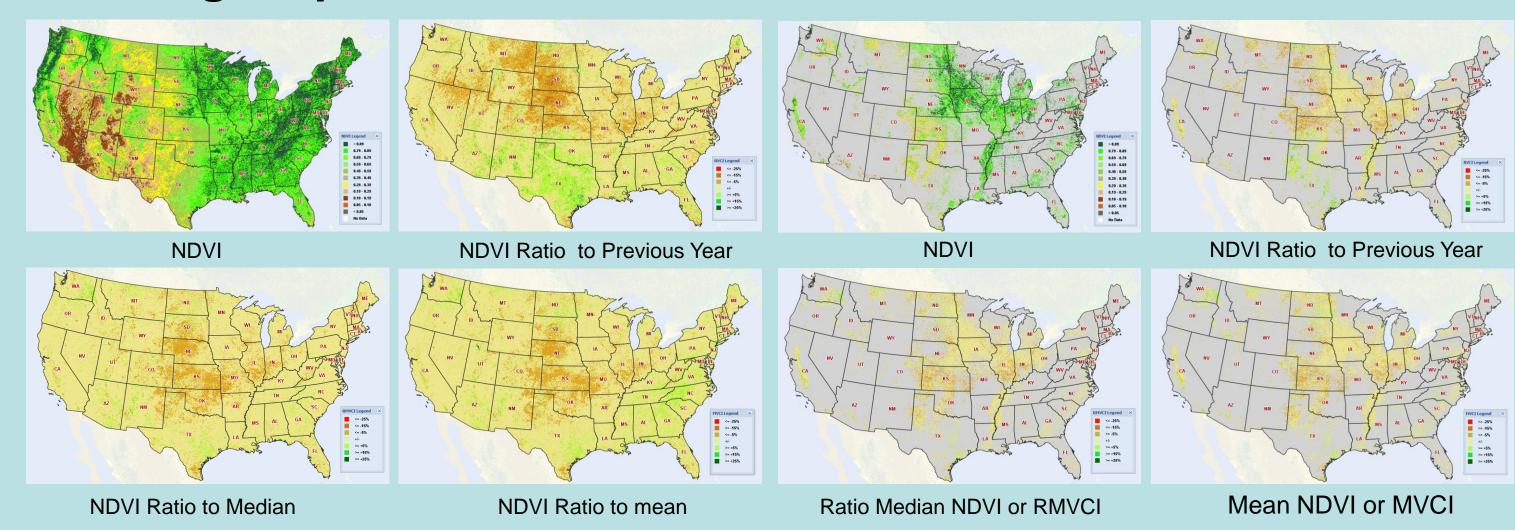
- OGC specifications and standards: WFS, WMS, WPS, WCS etc.
   Scalable, robust, and reusable Web service based service oriented
- •Scalable, robust, and reusable Web service based service oriented architecture.
- •Service workflow integration BPEL, BPEL execution engine, integrates data through interoperable services into decision support information (reports, tables, views, charts, maps etc.).

# **VegScape** - Vegetation Condition Explorer

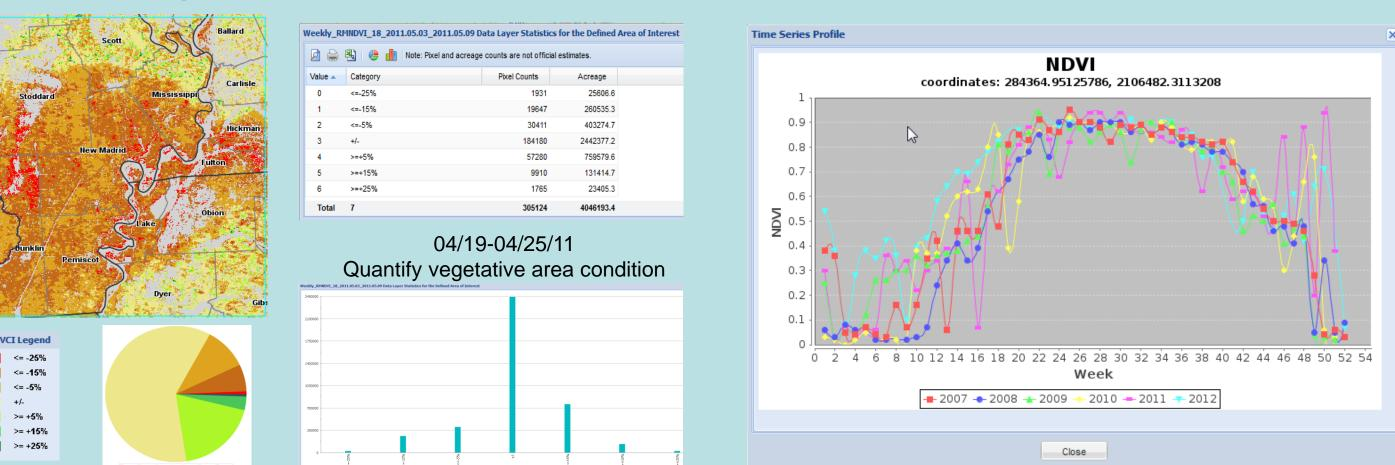
http://nassgeodata.gmu.edu/VegScape/



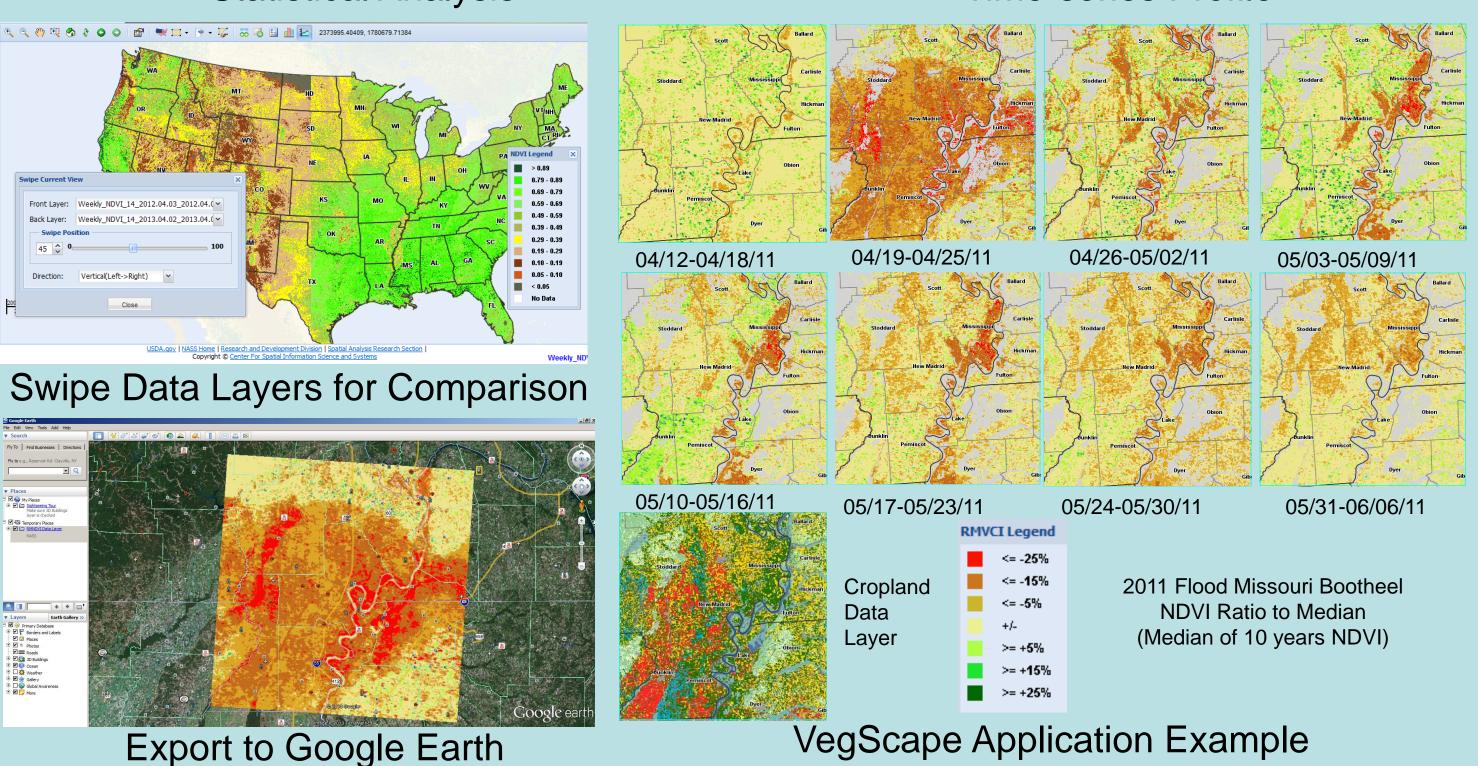
## VegScape VEGETATION INDEX & CROP MASKED MAPS



# **VegScape FUNCTIONS & APPLICATION HIGHLIGHTS**



Statistical Analysis Time-series Profile



### CONCLUSIONS

- •MODIS offers high spatial/temporal resolution and data continuity for cropland vegetation condition monitoring.
- •VegScape provides Irregular, ad-hoc data retrieval and processing for emergency assessment / reporting.
- •Web-based interactive mapping enables online geospatial data equal access, data exploration, navigation, querying, visualization, dissemination, and greatly improved user experiences.
- •The service oriented architecture allows scalability.
- The open GIS technology is robust and has better performance.
- •It greatly enhances geospatial crop vegetation condition information for decision support.