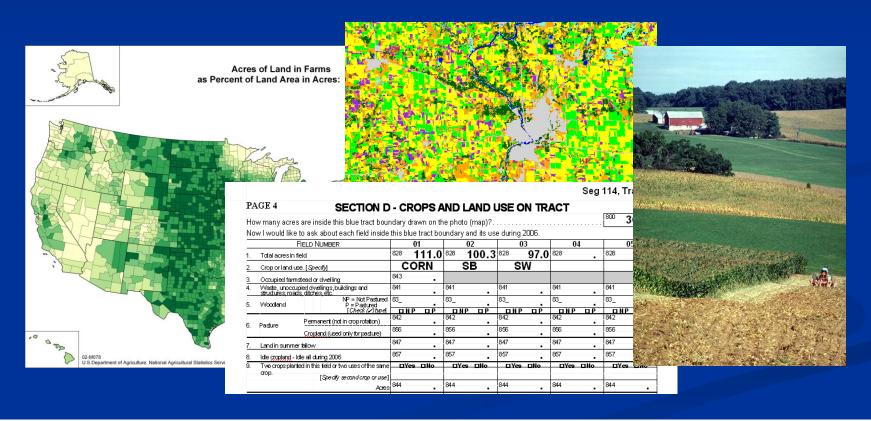
USDA / NASS National Agricultural Statistics Service







NASS Mission

- NASS is committed to providing timely, accurate, and useful statistics in service to U.S. agriculture.
 - Conduct surveys year-round and provide objective, unbiased statistics on a predetermined schedule.
 - Conduct the Census of Agriculture every five years - only source of consistent, comparable, & detailed agricultural data for U.S. counties.
 - Safeguard the privacy of data providers.



GIS Spatial and Statistical Data

- http://www.nass.usda.gov
- State/county survey & census data
- State & county-level boundaries
- Cropland Data Layer & NDVI
- Interactive maps & tables
- Static maps & graphs



http://www.nass.usda.gov



Published Reports

The New York Times

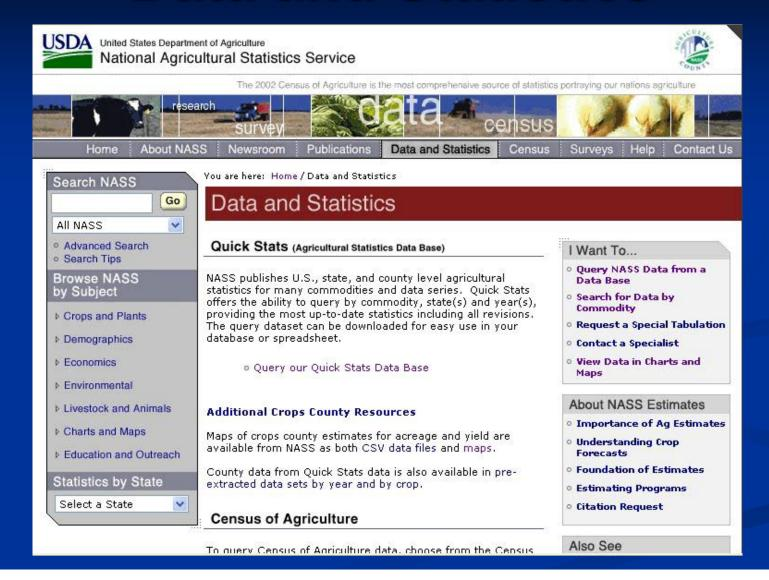
Business

Farmers to Plant Largest Amount of Corn Since '44





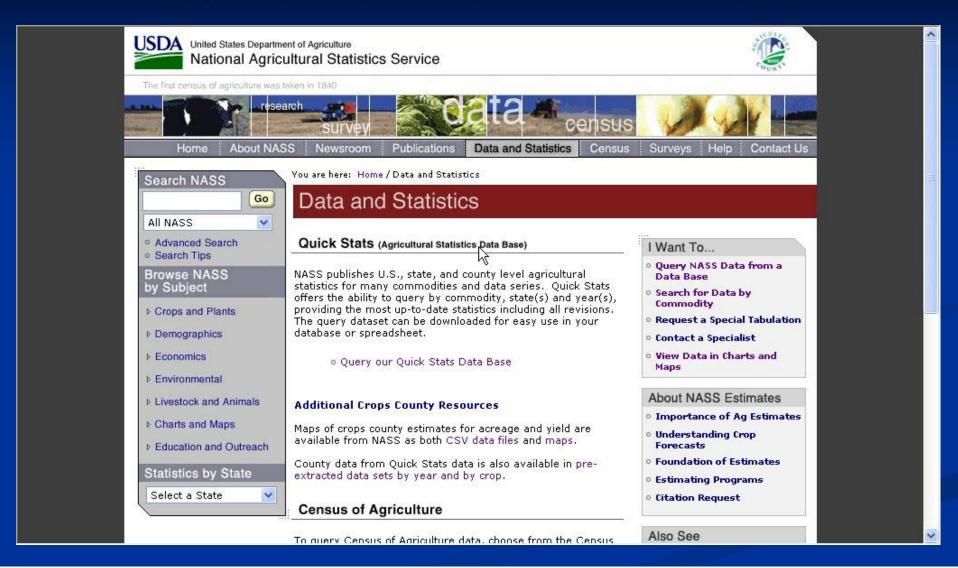
Data and Statistics





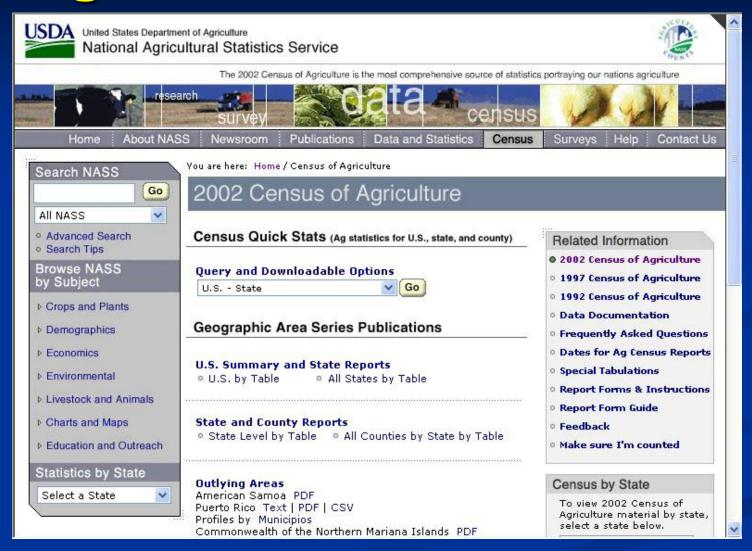


Quick Stats Data Base





Agricultural Census Data







Agricultural Census Data

2002 Census of Agriculture - Volume 1 Geographic Area Series Census, US - State Data



2002 Census of Agriculture Maps and Cartographic Resources



Agricultural Atlas Maps | Star Tree Map Index | Cartographic Boundary Files

The cartographic boundary files are generalized, digital vector files of state- and county-level geographic areas for which 2002 Census of Agriculture data are reported. The cartographic boundary files can be used with Geographic Information System (GIS) software as a base for medium to small-scale thematic mapping.

These boundary files are not map images. They were developed to support USDA-NASS projects involving map production for the 2002 Agricultural Atlas of the United States.

The cartographic boundary files on this site are in ESRI^m shapefile format.

States only - <u>Download Boundary zip file</u>, view metadata (<u>html</u>, <u>text</u>)

Counties only - Download Boundary zip file, view metadata (html, text)

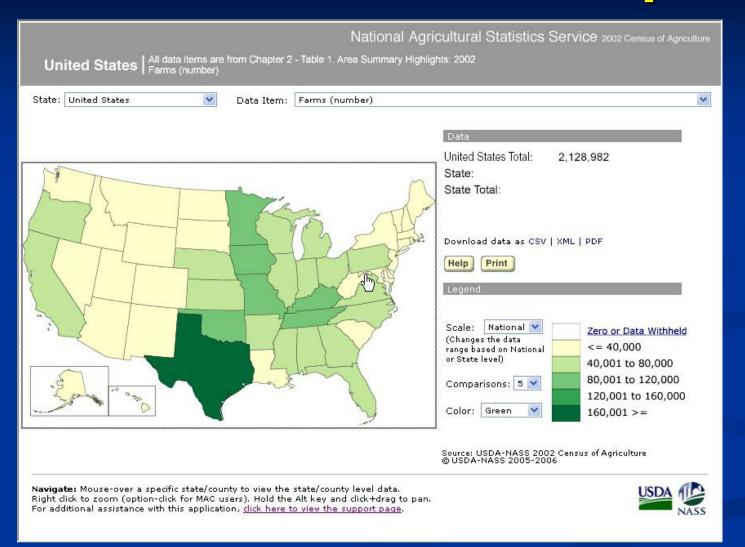
States and counties - Download Boundary zip file





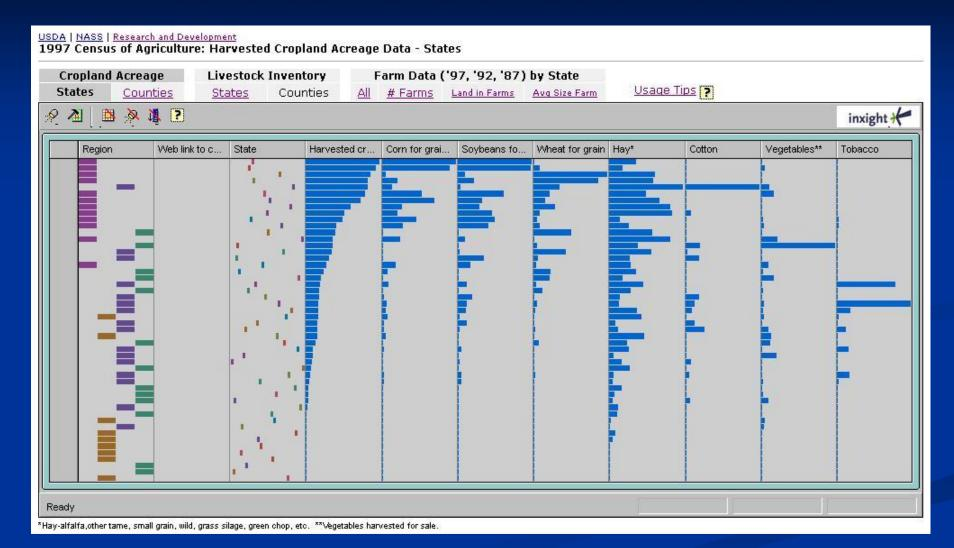


Interactive Census Maps





Interactive Census Tables







Census of Agriculture Atlas

Specialty Products and Special Studies

Minority and Women Principal Operators: 2002 and 1997

Profiles: State & County

U.S. Agricultural Atlas Maps

Quick Facts

Ranking: Market Value Ag Products

American Indian Reservations Text | PDF | CSV

Farm & Ranch Irrigation Survey

Census of Aquaculture - revised 2/7

Demographics of U.S. Farm Operators

Operators by Race Text | PDF | CSV

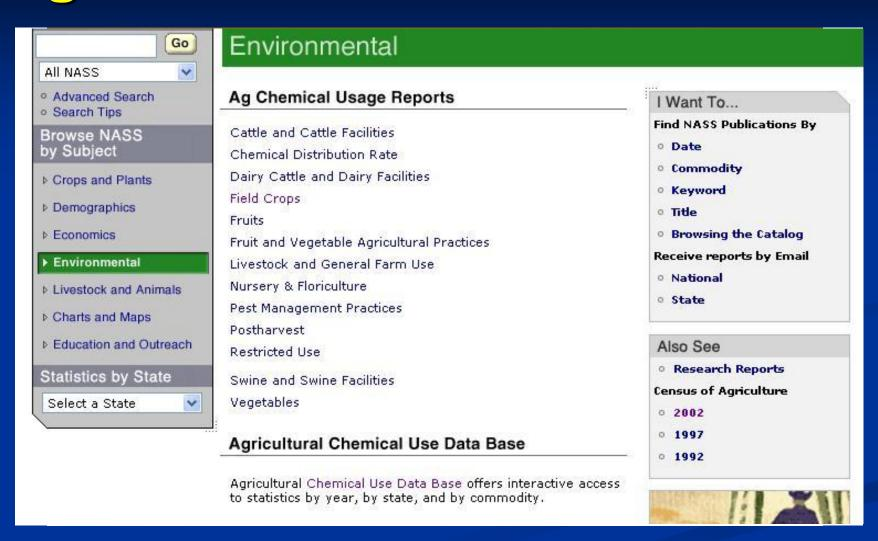
New England Region | State





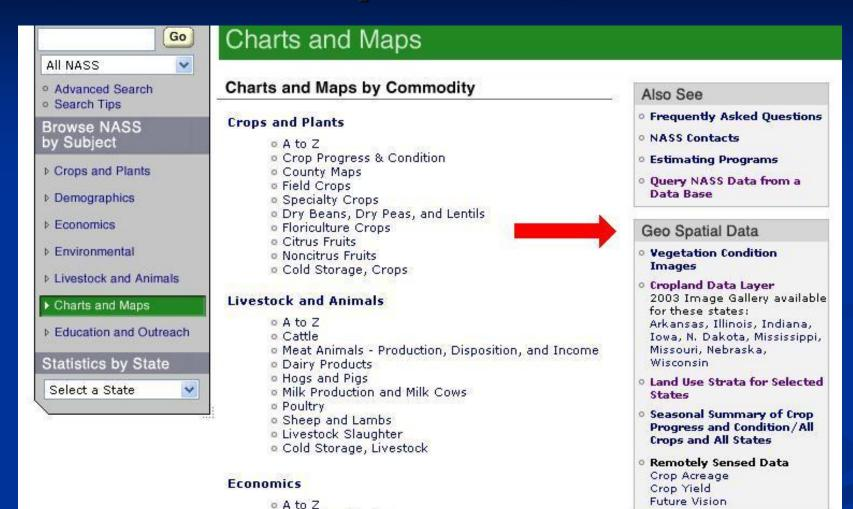
http://www.nass.usda.gov

Agricultural Chemical Use Data





http://www.massatsalalgaty/research



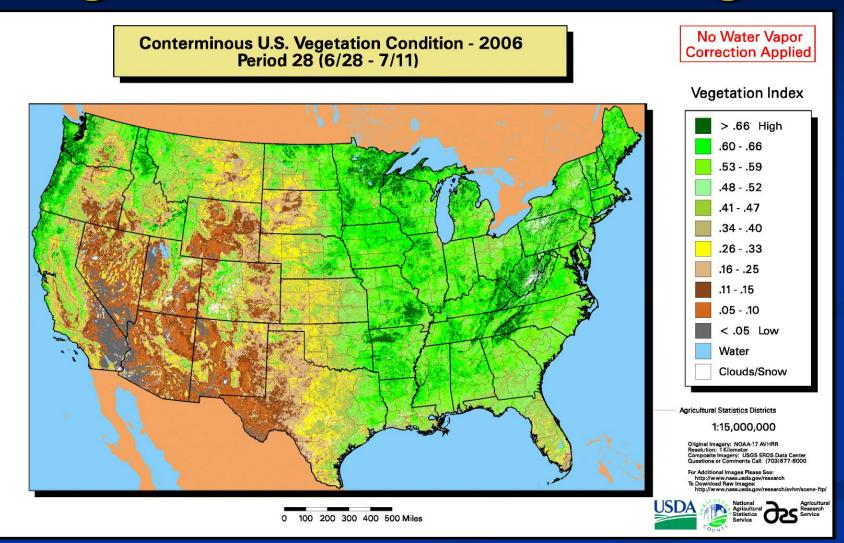
Agricultural Prices



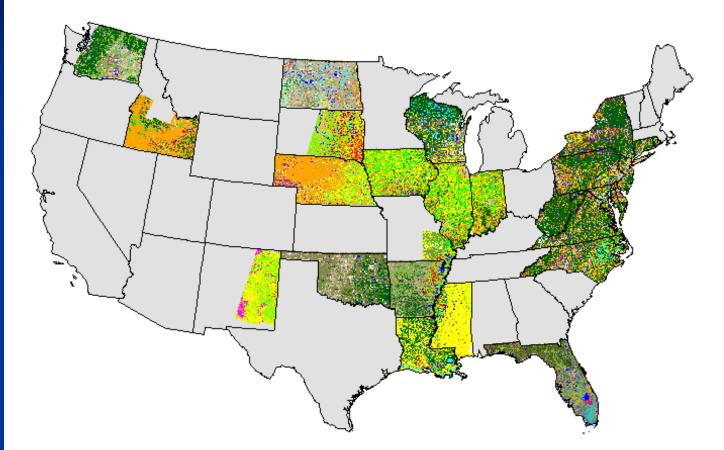




Vegetation Condition Images



Otpolantagaataayayes Program/

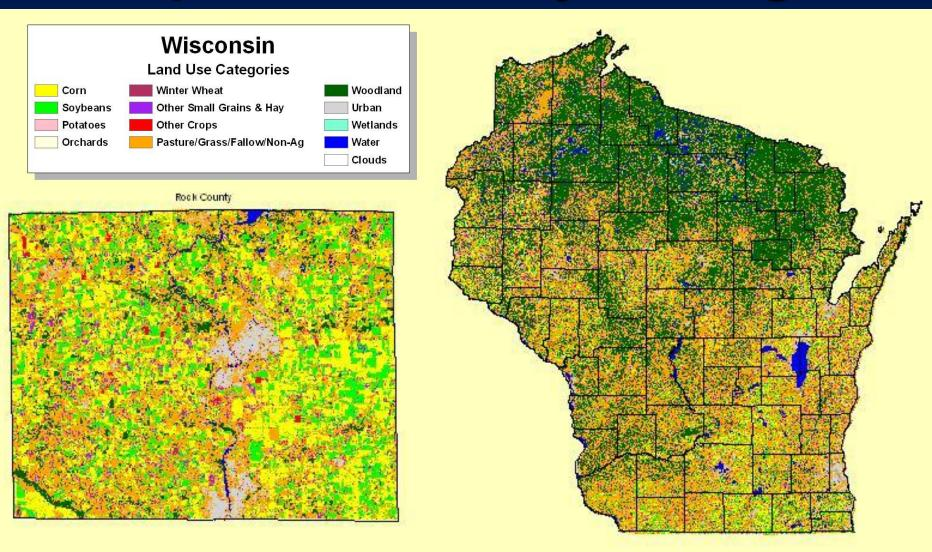


Cropland Data Layers - The First Decade



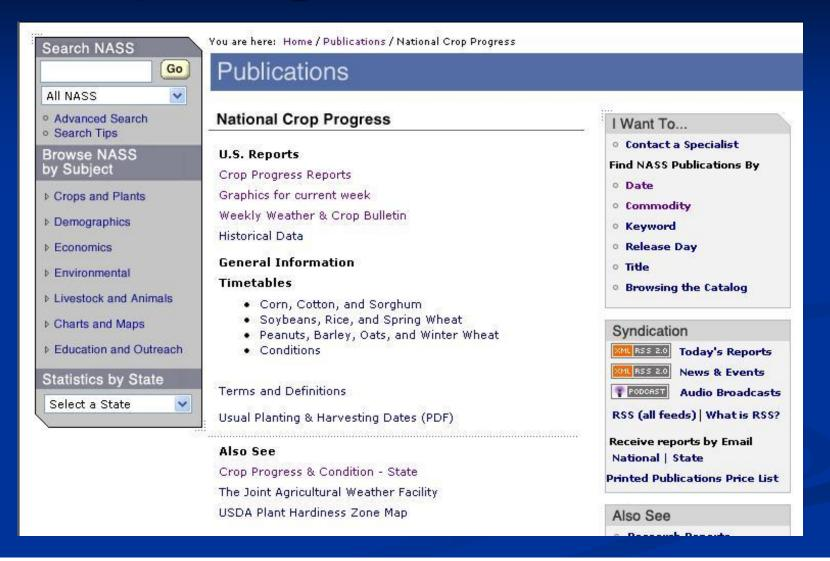


Cropland Data Layer Images





Crop Progress & Condition







Land Use Strata Data







Census and Survey Research Branch Data Quality | Statistical Methodology

Geospatial Information Branch Area Frame | Spatial Analysis

Missouri Land Use Strata - FAQ's (View other states' land use strata)

Available states:

Arkansas Delaware Indiana Iowa Louisiana Maryland Mississippi Missouri New Jersey Oregon

Pennsylvania

Tennessee

Virginia.

Wisconsin



View PDF * Color | B&W

View 640x480 JPEG Color | B&W

View full size JPEG Color | B&W

Download files:

mo strata c.avl (color legend) mo strata bw.avl (B&W legend) mo strata dd.dbf (attribute file) mo strata dd.shp (shapefile) mo strata dd.shx (index file)







Historical Data





http://www.nass.usda.gov

- NASS is the source for U.S. agricultural statistics
- Geospatial data NASS Research and Development Division
- Use in economic, environmental and demographic analysis.

